

BOARD OF DIRECTORS

METROPOLITAN ATLANTA RAPID TRANSIT AUTHORITY

PLANNING AND CAPITAL PROGRAMS COMMITTEE

THURSDAY, MARCH 28, 2024

ATLANTA, GEORGIA

MEETING SUMMARY

1. CALL TO ORDER AND ROLL CALL

Committee Vice-Chair Kathryn Powers called the meeting to order at 9:48 A.M.

Board Members Al Pond

Freda Hardage Present:

> James Durrett Kathryn Powers Roderick Frierson William Floyd

Valencia Williamson

Rita Scott Jennifer Ide Jacob Tzegaegbe Sagirah Jones

Board Members

Stacy Blakley Absent: Thomas Worthy

Jannine Miller Russell McMurry

Staff Members Present: Collie Greenwood

> Carrie Rocha Rhonda Allen George Wright Gena Major Peter Andrews Kevin Hurley Michael Kreher

Also in Attendance:

Justice Leah Ward Sears, Phyllis Bryant, Shelandra Cornick,
Jacqueline Holland, Kenya Hammond and Tyrene Huff

2. APPROVAL OF THE MINUTES

Planning and Capital Programs Committee Minutes from February 22, 2024

Approval of the Planning and Capital Program Minutes from February 22, 2024. On a motion by Board Member Pond, seconded by Board Member Ide, the motion passed by a vote of 7 to 0 with 1 member abstaining and 8 members present.

3. BRIEFING

Briefing - Five Points Transformation Project

Carrie Rocha, Chief Capital Officer, provided the Committee with an overview of the operational impacts of the upcoming Five Points Station Transformation project.

4. OTHER MATTERS

General Manager/CEO, Collie Greenwood, briefed the Committee on the Streetcar East Extension project and proposed infill stations along the Atlanta Beltline.

5. ADJOURNMENT


The Committee meeting adjourned at 10:26 A.M.

YouTube link: https://www.youtube.com/live/gWIpN8fX5Vg?feature=shared

Five Points Station Transformation Project Briefing

Planning & Capital Programs Committee

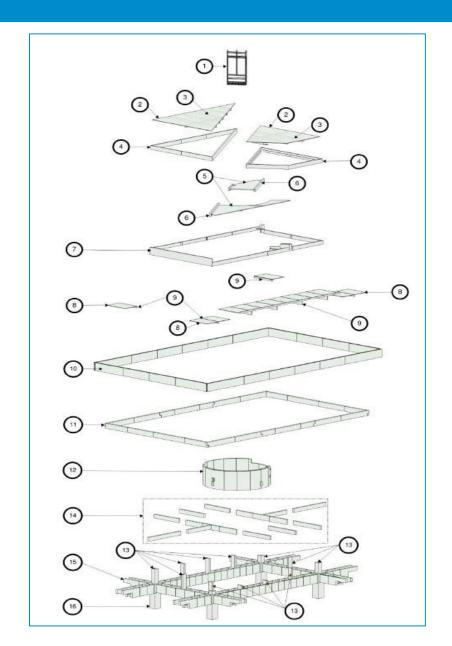
March 28, 2024





Briefing Contents

Project Status – Path to Construction Start Construction Impacts to Customers Next Steps




Project Status – Path to Construction Start

Completed Activities

- ✓ Memorandum of Agreement (MOA) for Mitigation 1/9/24
- ✓ Environmental Assessment (EA) Public Comments & Responses – 12/1/23 – 1/5/24
- ✓ Finding of No Significant Impact (FONSI) 3/25/24
- ✓ Section 4(f) Documentation Completed 3/25/24
- Historic American Buildings Survey (HABS) Photography by National Park Service (NPS) – 1/10/24

In-Progress Activities

- RAISE Paper Grant Agreement (PGA) to be Signed
- Site Plans for Accommodations Needed for Temporary Stops
- Finalize Plans for ADA Access Shuttle
- Deconstruction & Demolition CGMP Negotiations Complete
- Board Authorization for Deconstruction & Demolition Contracts







Construction Phase Planning

- Minimize disruption to travel patterns by providing continued access to Downtown and nearby stations
- No pedestrian or bus access to Five Points Station
- Rail transfers are possible within the station
- When project is complete, routes should be restored to serve Five Points (as planned through the Bus Network Redesign project)

Detour Strategies



Maintain direct downtown access where possible by continuing through-routing where it already exists



Detour bus routes that terminate and layover at Five Points Station to other nearby stations

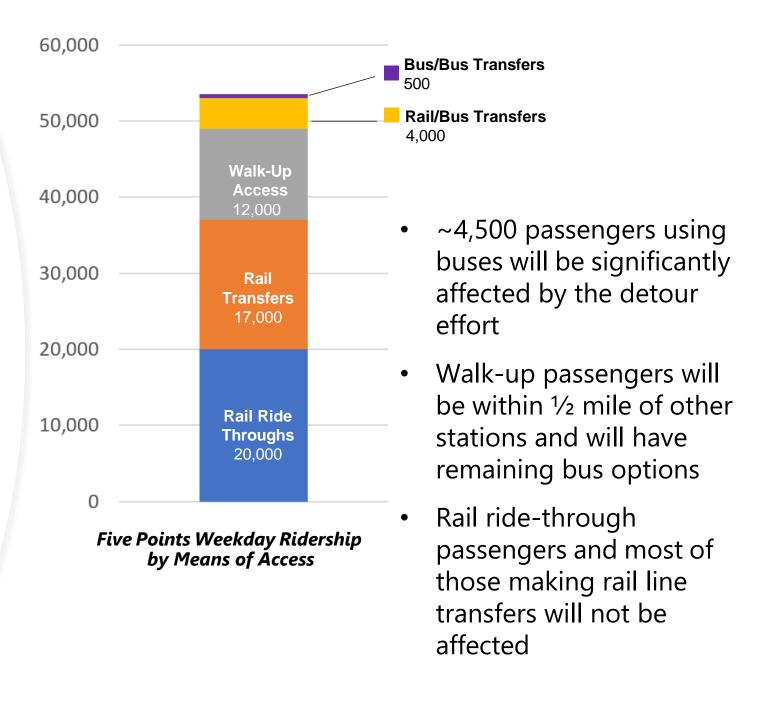


Increase capacity at nearby stations by making temporary/tactical transit accommodations (coordinated with City of Atlanta)



Adjust key schedules in April 2024 mark-up to prepare for detours


Rider Impacts





Operational Changes & Customer Impacts During Construction

- No pedestrian access at street levels; contractor and emergency access/egress only.
- Concourse Level (faregates) will be closed
 - No patron restrooms; employee restroom near Marble Room on outer East Platform
 - No elevator access from N/S to E/W Platform levels; must ride to adjacent station(s) and return on opposite direction to access other platform
- Transfers for rail service between platforms will not be affected.
- Closure to plaza/concourse is planned for 18 months, duration will be refined as design progresses.
- Accommodations will be made to reopen the plaza/concourse access during the World Cup.
- Construction will continue through 2028.



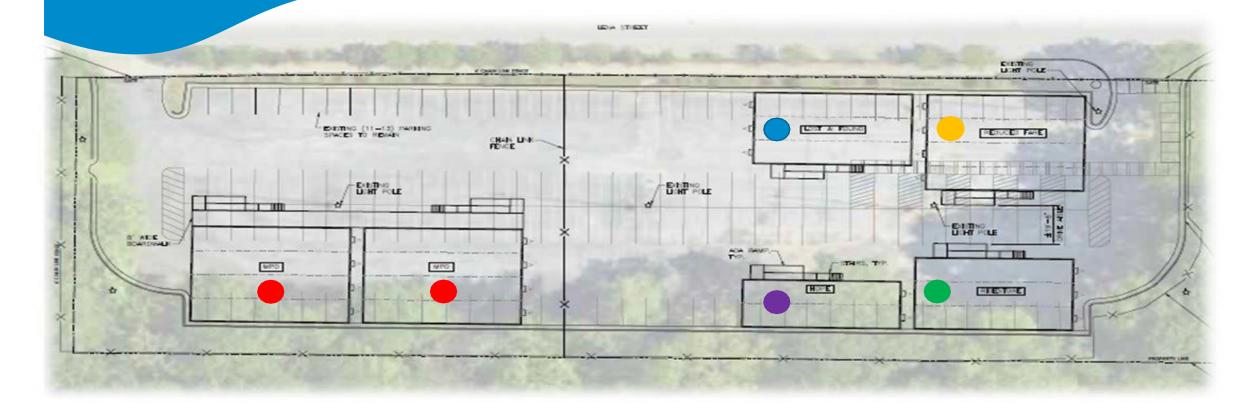


Ashby Station Relocation

MARTA Police Central Precinct (west line) – coverage maintained in station —

Lost and Found
Reduced Fare

Ride Store
MARTA HOPE



Closing During Construction

FIVE POINTS FARM

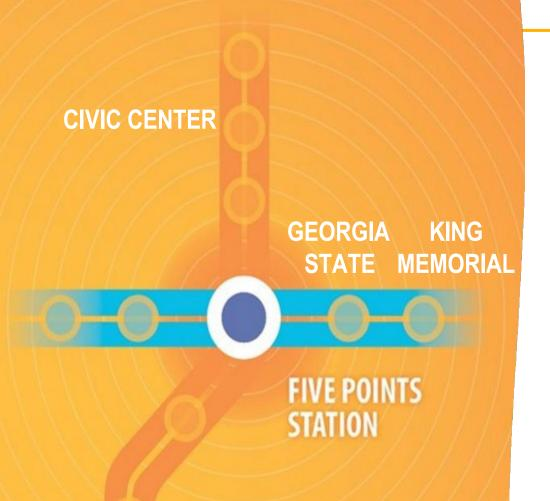
A MARTA MAKEOVER COMMUNITY GARDEN





Connecting communities through transit, soccer, and leadership training.

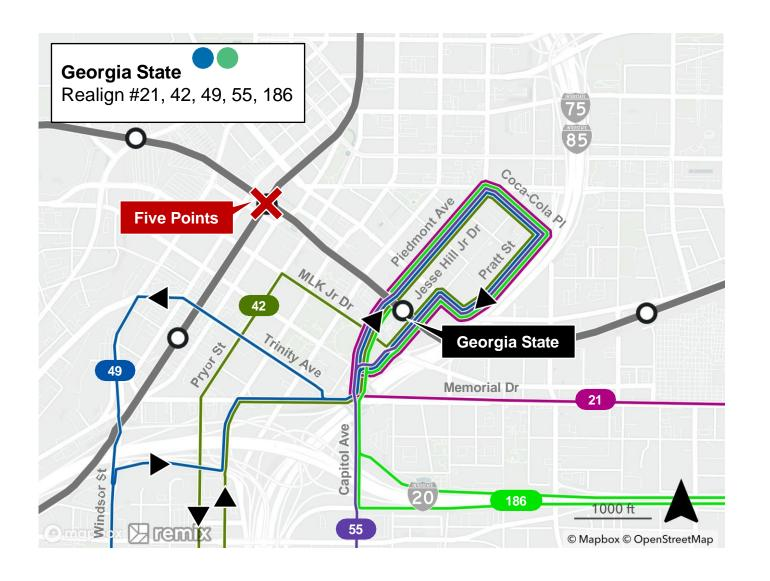




| Rail Station | Bus Routes Detoured |
|---------------|-------------------------------|
| Georgia State | 21 – Memorial Dr |
| | 42 – Pryor Rd |
| | 49 – McDonough Blvd |
| | 55 – Jonesboro Rd |
| | 186 - Rainbow Dr/South DeKalb |
| King Memorial | 26 - Marietta St/Perry Blvd |
| | 899 – Old Fourth Ward |
| Civic Center | 816 – North Highland Ave |

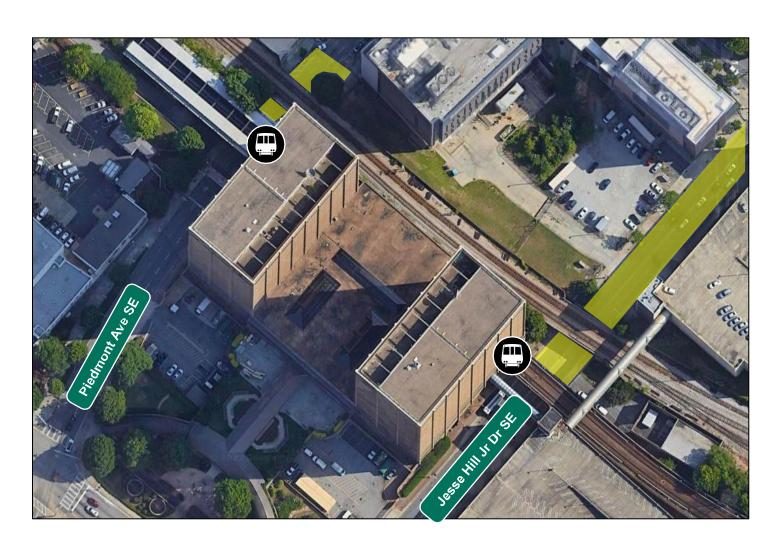
| | Route 3 – Martin Luther King Jr Dr/Auburn Ave |
|---------------------|---|
| Maintain Service in | Route 40 – Peachtree St/ Downtown |
| Five Points Area | Route 813 – Atlanta University Center |

Detour Routes to Georgia State



- Realign the following routes to Georgia State Station
 - 21 Memorial Dr
 - 42 Pryor Rd
 - 49 McDonough Blvd
 - 55 Jonesboro Rd
 - 186 Rainbow Dr/South DeKalb
- Operational and Customer Experience challenges at the station will be addressed

Detour Routes to Georgia State



- Temporary bus stop zones to be added on Piedmont Ave and Jesse Hill Jr Dr
- Additional layover-only space will be added on Jesse Hill Jr Dr
- On Piedmont Ave, we will be converting no parking areas to dedicated parking for MARTA fleet vehicles

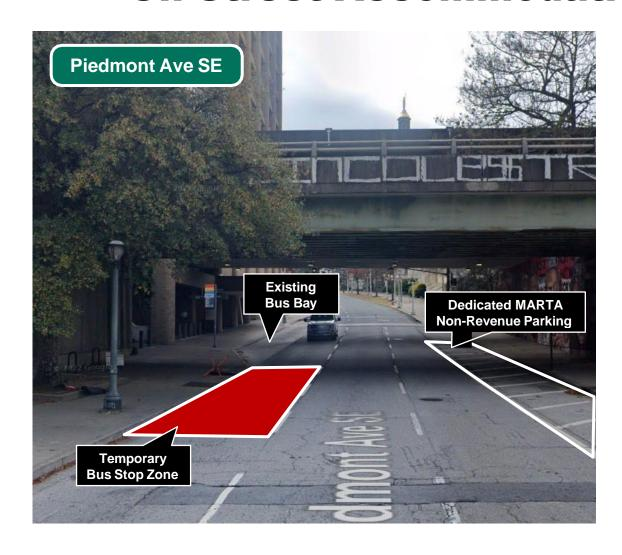


Rail station entrance



Detoured bus operations to be relocated to these areas

Detour Routes to Georgia State On-Street Accommodations



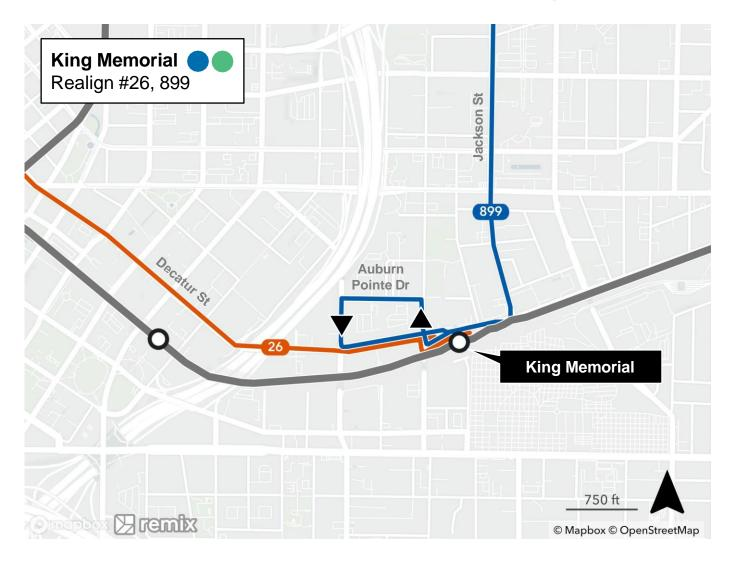


Detour Routes to Georgia State On-Street Accommodations



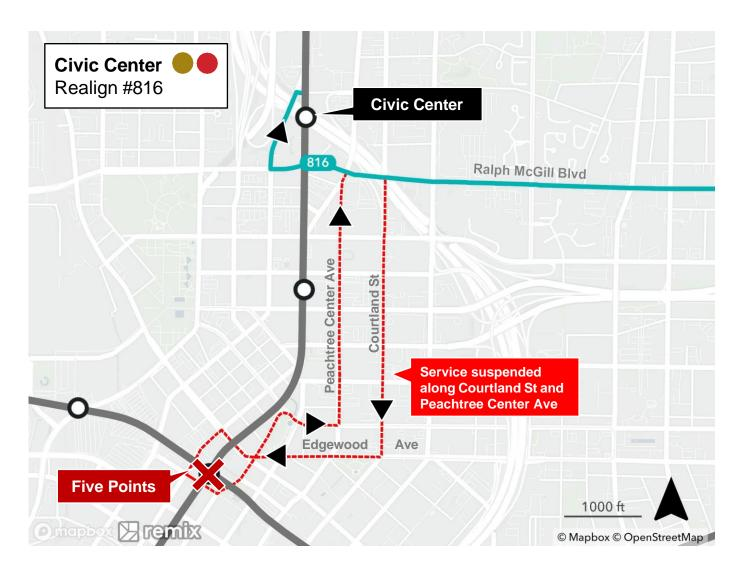
- On Jesse Hill Jr Dr, a temporary bus stop to be added under the freight railroad bridge
- Additional layover-only space to be established along Jesse Hill Jr Dr, clear of the GSU Petit Science Center service driveway

Detour Routes to King Memorial



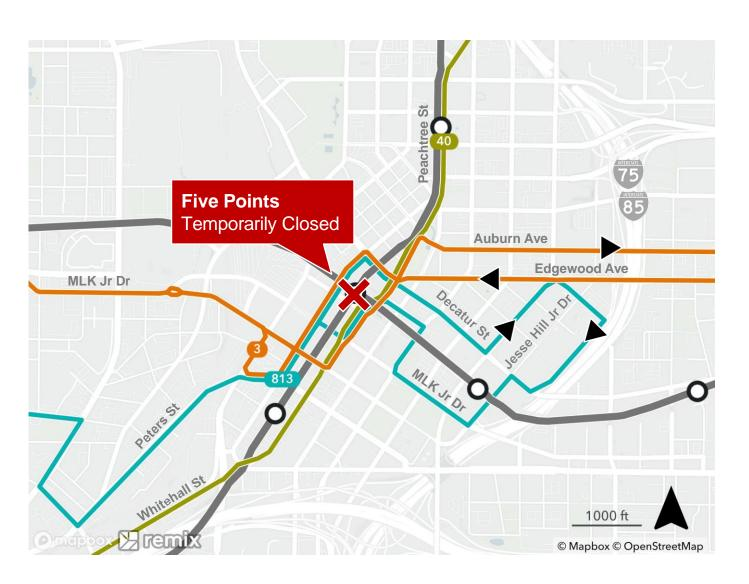
- Realign the following routes to King Memorial Station
 - 26 Marietta St/Perry Blvd
 - 899 Old Fourth Ward
- Does not require additional on-street accommodations

Detour Service to Civic Center



- Realign the following route to Civic Center Station
 - 816 North Highland Ave
- Does not require additional onstreet accommodations
- Service suspended along
 Courtland St and Peachtree
 Center Ave, though closed stops
 will remain within walking
 distance of other service

Maintain Five Points Area Access by Through-Routing



- Five Points Station area is within ½ mile (10-minute walk) of other stations
- Three bus routes will continue to operate through the area during the station closure
 - Route 3 Martin Luther King Jr Dr/Auburn Ave
 - Route 40 Peachtree St/ Downtown
 - Route 813 Atlanta University Center



Five Points Transformation – ADA Rail Line Transfer Shuttle

SERVICE PLAN

Daily Service Hours: 22

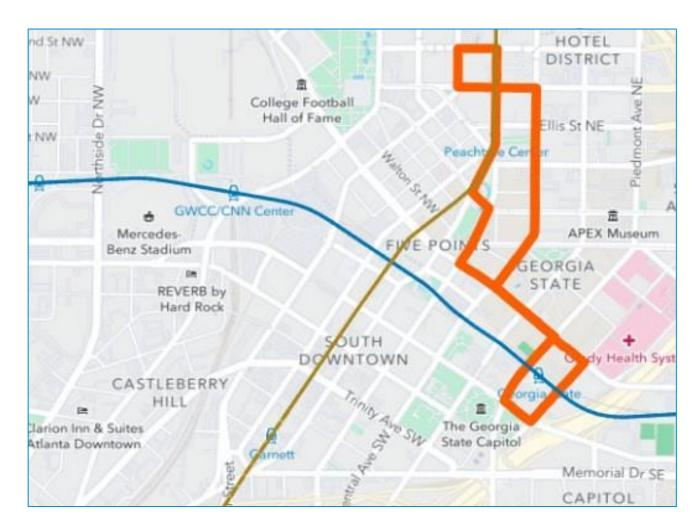
Headway: Approx. -5 Mins or Load n' Go

Runtime: 10 Minutes Roundtrip

Route Miles: 2.33

Daily Buses needed: 3

This Alignment will connect **Georgia State Station to Peachtree Center Station** to accommodate
North / South to East / West Transfers for nonambulatory customers





Construction Contract – CMAR Delivery

- Skanska USA Building Inc, currently is performing preconstruction services during design of the Five Points Station.
- These services are in conjunction with SOM (designer) to provide detail plans and designs to deconstruct, demolish, and build back a new canopy structure at the Five Points Station.
- Currently, deconstruction and demolition are planned to start in June 2024. Once, the remaining design packages are complete, Skanska will be able to progress to the transformation phase of construction.





Deconstruction Major Tasks

- Advertise forthcoming station entrance closure and construction.
- Secure construction area with fencing.
- Close entrance of station.
- Isolate concourse and plaza level power from platforms.
- Close Alabama Street (south face of station) to service as a staging area.
- Engineer removal of existing post tension concrete structure.
- Maintain existing waterproofing.

Before deconstruction will start, all services provided by the Authority- Hope Office, Lost and Found, Reduced Fare, Ride Store, and Police - will be relocated to a temporary compound at Ashby Station West parking lot.





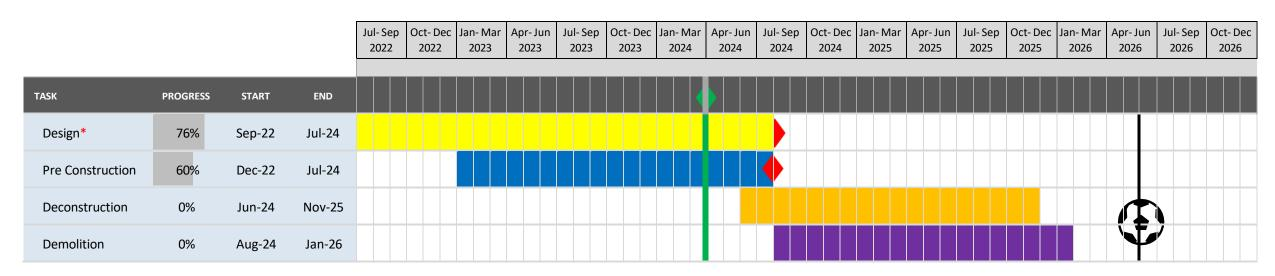
Demolition Major Tasks

- Relocate, cap and seal existing fire protection system to only service the platforms.
- Remove existing furniture.
- Remove existing escalators.
- Clear vegetation and concrete off site.





Deconstruction / Demolition Schedule



*Design:

- Deconstruction and Demolition at 100%
- Build Back at 60%

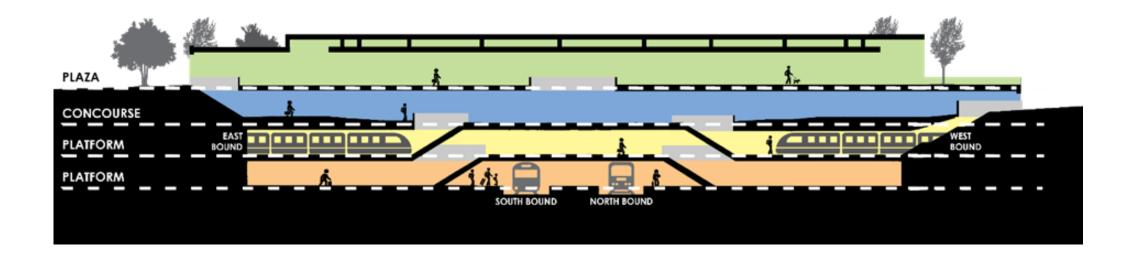
Future Construction

- Civil
- Vertical Transportation
- Transformation (Canopy)



Next Steps

- Received revised proposal from Skanska, under review.
- Future resolution to approve the Authorization of funding for Deconstruction of the existing canopy and Demolition of select infrastructure inside the station. Will return to the Board once the cost and DBE percentages have been finalized with Skanska.





Thank You



INFILL STATIONS





Proposed Murphy Crossing infill station location

1



STREETCAR EAST EXTENSION

Work on this project is focused on two areas of study:


- The feasibility and cost for replacing wired streetcars with smaller, electric, offcatenary wire trains.
- How to improve the efficiency and experience of the existing streetcar.



Five Points Station Transformation Project Briefing

Planning & Capital Programs Committee


March 28, 2024





Briefing Contents

Project Status – Path to Construction Start Construction Impacts to Customers Next Steps




Project Status – Path to Construction Start

Completed Activities

- ✓ Memorandum of Agreement (MOA) for Mitigation 1/9/24
- ✓ Environmental Assessment (EA) Public Comments & Responses – 12/1/23 – 1/5/24
- ✓ Finding of No Significant Impact (FONSI) 3/25/24
- ✓ Section 4(f) Documentation Completed 3/25/24
- Historic American Buildings Survey (HABS) Photography by National Park Service (NPS) – 1/10/24

In-Progress Activities

- RAISE Paper Grant Agreement (PGA) to be Signed
- Site Plans for Accommodations Needed for Temporary Stops
- Finalize Plans for ADA Access Shuttle
- Deconstruction & Demolition CGMP Negotiations Complete
- Board Authorization for Deconstruction & Demolition Contracts







Construction Phase Planning

- Minimize disruption to travel patterns by providing continued access to Downtown and nearby stations
- No pedestrian or bus access to Five Points Station
- Rail transfers are possible within the station
- When project is complete, routes should be restored to serve Five Points (as planned through the Bus Network Redesign project)

Detour Strategies



Maintain direct downtown access where possible by continuing through-routing where it already exists



Detour bus routes that terminate and layover at Five Points Station to other nearby stations




Increase capacity at nearby stations by making temporary/tactical transit accommodations (coordinated with City of Atlanta)



Adjust key schedules in April 2024 mark-up to prepare for detours


Rider Impacts





Operational Changes & Customer Impacts During Construction

- No pedestrian access at street levels; contractor and emergency access/egress only.
- Concourse Level (faregates) will be closed
 - No patron restrooms; employee restroom near Marble Room on outer East Platform
 - No elevator access from N/S to E/W Platform levels; must ride to adjacent station(s) and return on opposite direction to access other platform
- Transfers for rail service between platforms will not be affected.
- Closure to plaza/concourse is planned for 18 months, duration will be refined as design progresses.
- Accommodations will be made to reopen the plaza/concourse access during the World Cup.
- Construction will continue through 2028.






Ashby Station Relocation

MARTA Police Central Precinct (west line) – coverage maintained in station —

Lost and Found
Reduced Fare

Ride Store
MARTA HOPE



Closing During Construction

FIVE POINTS FARM

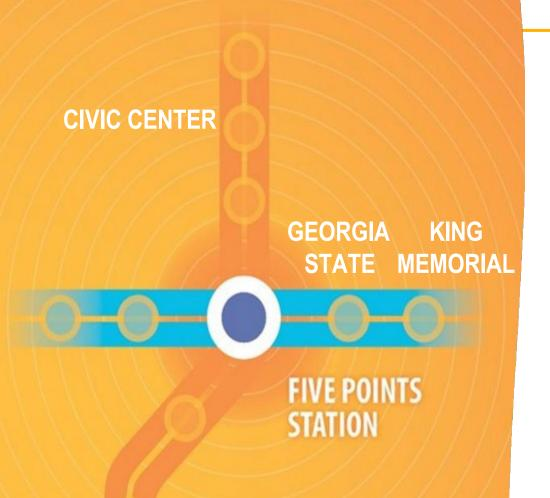
A MARTA MAKEOVER COMMUNITY GARDEN





Connecting communities through transit, soccer, and leadership training.






| Rail Station | Bus Routes Detoured |
|---------------|-------------------------------|
| Georgia State | 21 – Memorial Dr |
| | 42 – Pryor Rd |
| | 49 – McDonough Blvd |
| | 55 – Jonesboro Rd |
| | 186 - Rainbow Dr/South DeKalb |
| King Memorial | 26 - Marietta St/Perry Blvd |
| | 899 – Old Fourth Ward |
| Civic Center | 816 – North Highland Ave |


| Through-Routed to | Route 3 – Martin Luther King Jr Dr/Auburn Ave |
|--------------------------------------|---|
| Maintain Service in Five Points Area | Route 40 – Peachtree St/ Downtown |
| | Route 813 – Atlanta University Center |

Detour Routes to Georgia State



- Realign the following routes to Georgia State Station
 - 21 Memorial Dr
 - 42 Pryor Rd
 - 49 McDonough Blvd
 - 55 Jonesboro Rd
 - 186 Rainbow Dr/South DeKalb
- Operational and Customer Experience challenges at the station will be addressed

Detour Routes to Georgia State



- Temporary bus stop zones to be added on Piedmont Ave and Jesse Hill Jr Dr
- Additional layover-only space will be added on Jesse Hill Jr Dr
- On Piedmont Ave, we will be converting no parking areas to dedicated parking for MARTA fleet vehicles

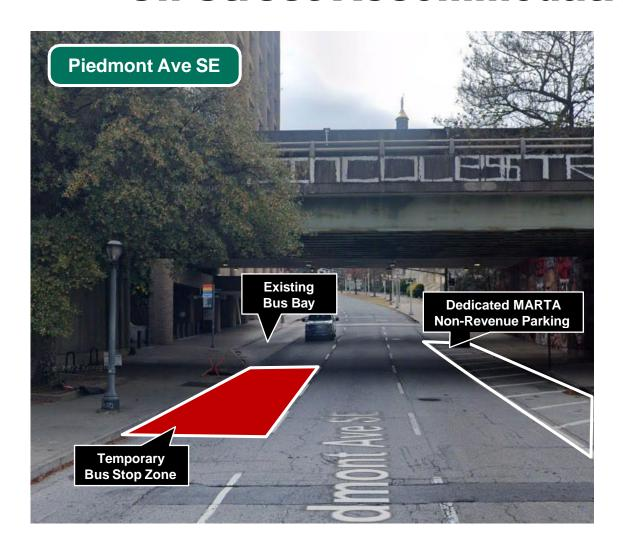


Rail station entrance



Detoured bus operations to be relocated to these areas

Detour Routes to Georgia State On-Street Accommodations






Detour Routes to Georgia State On-Street Accommodations



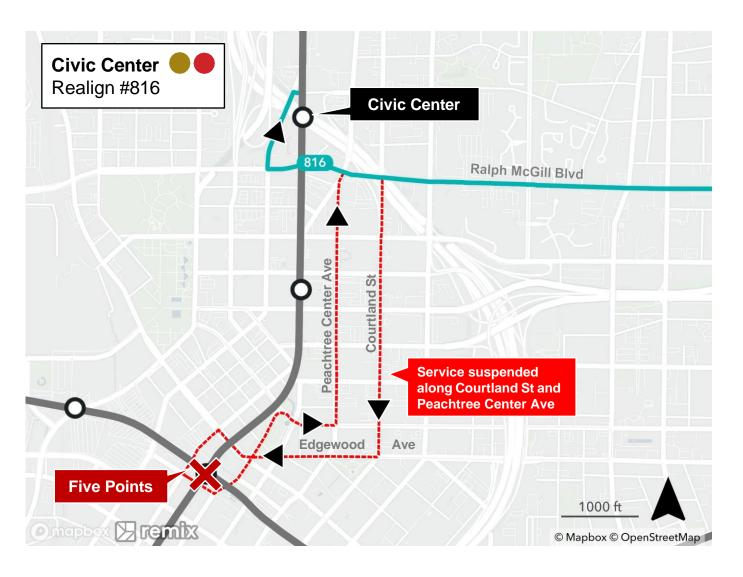
- On Jesse Hill Jr Dr, a temporary bus stop to be added under the freight railroad bridge
- Additional layover-only space to be established along Jesse Hill Jr Dr, clear of the GSU Petit Science Center service driveway

Detour Routes to King Memorial




- Realign the following routes to King Memorial Station
 - 26 Marietta St/Perry Blvd
 - 899 Old Fourth Ward
- Does not require additional on-street accommodations

Detour Service to Civic Center



- Realign the following route to Civic Center Station
 - 816 North Highland Ave
- Does not require additional onstreet accommodations
- Service suspended along
 Courtland St and Peachtree
 Center Ave, though closed stops will remain within walking distance of other service

Maintain Five Points Area Access by Through-Routing



- Five Points Station area is within ½ mile (10-minute walk) of other stations
- Three bus routes will continue to operate through the area during the station closure
 - Route 3 Martin Luther King Jr Dr/Auburn Ave
 - Route 40 Peachtree St/ Downtown
 - Route 813 Atlanta University Center



Five Points Transformation – ADA Rail Line Transfer Shuttle

SERVICE PLAN

Daily Service Hours: 22


Headway: Approx. -5 Mins or Load n' Go

Runtime: 10 Minutes Roundtrip

Route Miles: 2.33

Daily Buses needed: 3

This Alignment will connect **Georgia State Station to Peachtree Center Station** to accommodate
North / South to East / West Transfers for nonambulatory customers





Construction Contract – CMAR Delivery

- Skanska USA Building Inc, currently is performing preconstruction services during design of the Five Points Station.
- These services are in conjunction with SOM (designer) to provide detail plans and designs to deconstruct, demolish, and build back a new canopy structure at the Five Points Station.
- Currently, deconstruction and demolition are planned to start in June 2024. Once, the remaining design packages are complete, Skanska will be able to progress to the transformation phase of construction.





Deconstruction Major Tasks

- Advertise forthcoming station entrance closure and construction.
- Secure construction area with fencing.
- Close entrance of station.
- Isolate concourse and plaza level power from platforms.
- Close Alabama Street (south face of station) to service as a staging area.
- Engineer removal of existing post tension concrete structure.
- Maintain existing waterproofing.

Before deconstruction will start, all services provided by the Authority- Hope Office, Lost and Found, Reduced Fare, Ride Store, and Police - will be relocated to a temporary compound at Ashby Station West parking lot.






Demolition Major Tasks

- Relocate, cap and seal existing fire protection system to only service the platforms.
- Remove existing furniture.
- Remove existing escalators.
- Clear vegetation and concrete off site.





Deconstruction / Demolition Schedule



*Design:

- Deconstruction and Demolition at 100%
- Build Back at 60%


Future Construction

- Civil
- Vertical Transportation
- Transformation (Canopy)



Next Steps

- Received revised proposal from Skanska, under review.
- Future resolution to approve the Authorization of funding for Deconstruction of the existing canopy and Demolition of select infrastructure inside the station. Will return to the Board once the cost and DBE percentages have been finalized with Skanska.





Thank You



INFILL STATIONS





Proposed Murphy Crossing infill station location

1



STREETCAR EAST EXTENSION

Work on this project is focused on two areas of study:

- The feasibility and cost for replacing wired streetcars with smaller, electric, offcatenary wire trains.
- How to improve the efficiency and experience of the existing streetcar.



Five Points Station Transformation Project Briefing

Planning & Capital Programs Committee

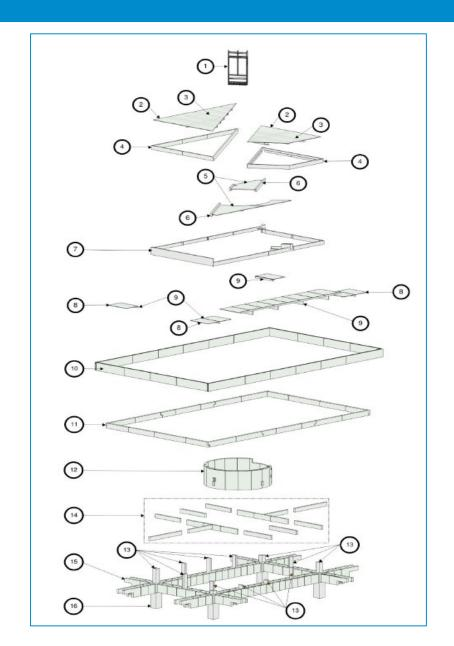
March 28, 2024





Briefing Contents

Project Status – Path to Construction Start Construction Impacts to Customers Next Steps




Project Status – Path to Construction Start

Completed Activities

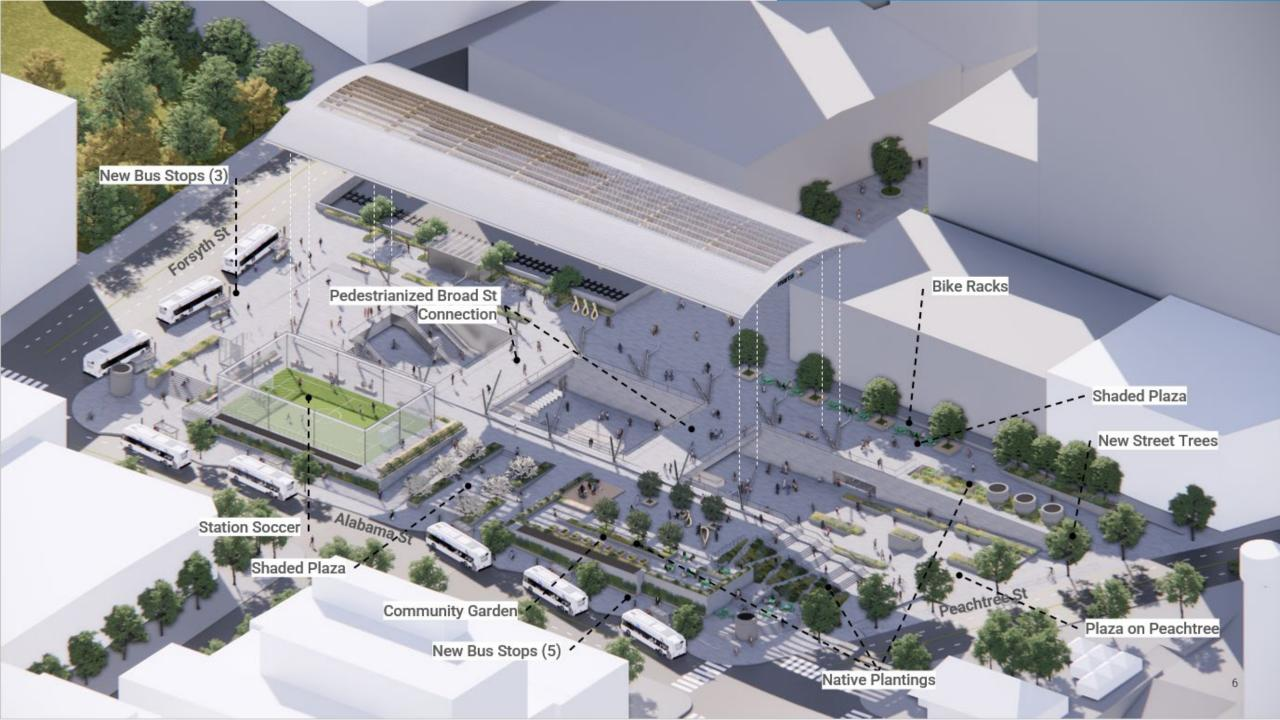
- ✓ Memorandum of Agreement (MOA) for Mitigation 1/9/24
- Environmental Assessment (EA) Public Comments & Responses – 12/1/23 – 1/5/24
- ✓ Finding of No Significant Impact (FONSI) 3/25/24
- ✓ Section 4(f) Documentation Completed 3/25/24
- Historic American Buildings Survey (HABS) Photography by National Park Service (NPS) – 1/10/24

In-Progress Activities

- RAISE Paper Grant Agreement (PGA) to be Signed
- Site Plans for Accommodations Needed for Temporary Stops
- Finalize Plans for ADA Access Shuttle
- Deconstruction & Demolition CGMP Negotiations Complete
- Board Authorization for Deconstruction & Demolition Contracts







Construction Phase Planning

- Minimize disruption to travel patterns by providing continued access to Downtown and nearby stations
- No pedestrian or bus access to Five Points Station
- Rail transfers are possible within the station
- When project is complete, routes should be restored to serve Five Points (as planned through the Bus Network Redesign project)

Detour Strategies



Maintain direct downtown access where possible by continuing through-routing where it already exists



Detour bus routes that terminate and layover at Five Points Station to other nearby stations

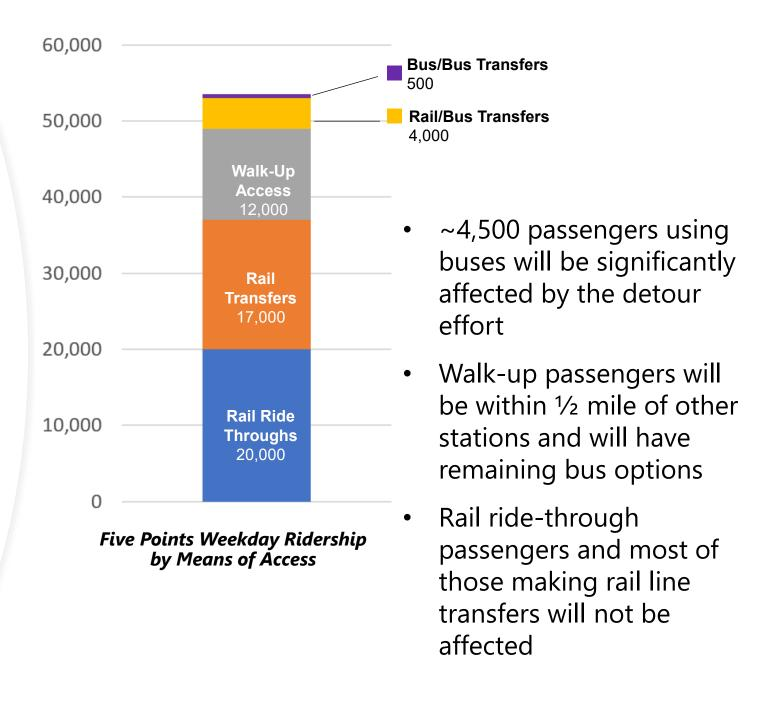


Increase capacity at nearby stations by making temporary/tactical transit accommodations (coordinated with City of Atlanta)



Adjust key schedules in April 2024 mark-up to prepare for detours

Rider Impacts





Operational Changes & Customer Impacts During Construction

- No pedestrian access at street levels; contractor and emergency access/egress only.
- Concourse Level (faregates) will be closed
 - No patron restrooms; employee restroom near Marble Room on outer East Platform
 - No elevator access from N/S to E/W Platform levels; must ride to adjacent station(s) and return on opposite direction to access other platform
- Transfers for rail service between platforms will not be affected.
- Closure to plaza/concourse is planned for 18 months, duration will be refined as design progresses.
- Accommodations will be made to reopen the plaza/concourse access during the World Cup.
- Construction will continue through 2028.



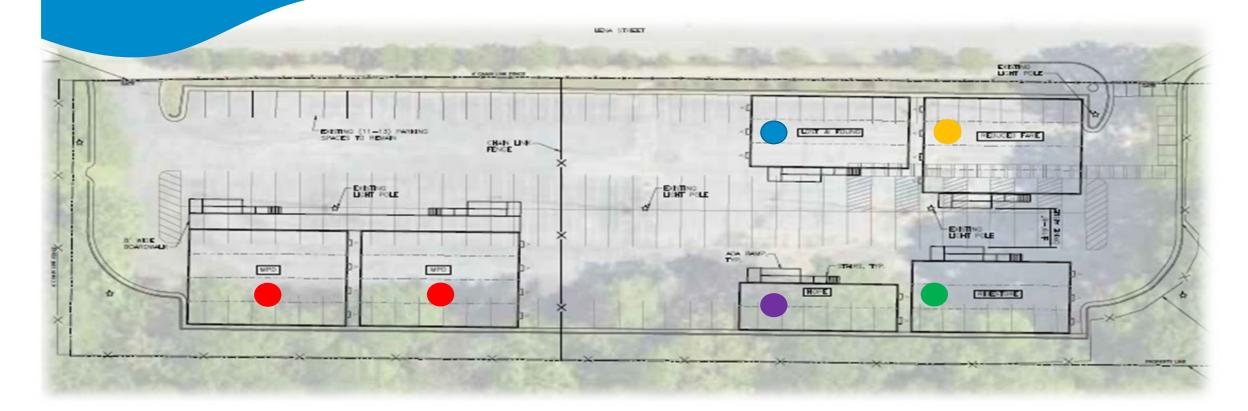


Ashby Station Relocation

MARTA Police Central Precinct (west line) – coverage maintained in station

Lost and Found
Reduced Fare

Ride Store
MARTA HOPE



Closing During Construction

FIVE POINTS FARM

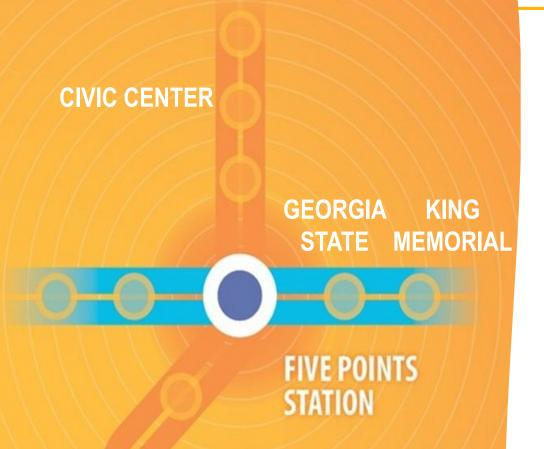
A MARTA MAKEOVER COMMUNITY GARDEN





Connecting communities through transit, soccer, and leadership training.

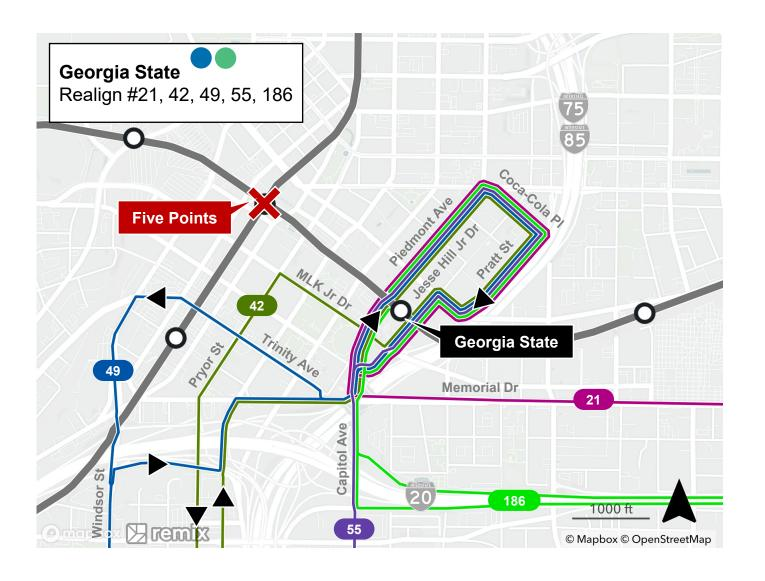




| Rail Station | Bus Routes Detoured |
|---------------|-------------------------------|
| Georgia State | 21 – Memorial Dr |
| | 42 – Pryor Rd |
| | 49 – McDonough Blvd |
| | 55 – Jonesboro Rd |
| | 186 - Rainbow Dr/South DeKalb |
| King Memorial | 26 - Marietta St/Perry Blvd |
| | 899 – Old Fourth Ward |
| Civic Center | 816 – North Highland Ave |

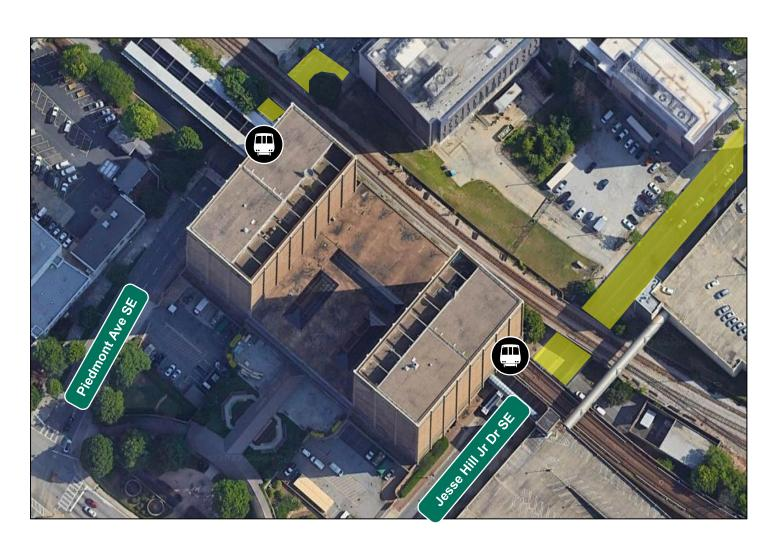
| • | Route 3 – Martin Luther King Jr Dr/Auburn Ave |
|---------------------|---|
| Maintain Service in | Route 40 – Peachtree St/ Downtown |
| Five Points Area | Route 813 – Atlanta University Center |

Detour Routes to Georgia State



- Realign the following routes to Georgia State Station
 - 21 Memorial Dr
 - 42 Pryor Rd
 - 49 McDonough Blvd
 - 55 Jonesboro Rd
 - 186 Rainbow Dr/South DeKalb
- Operational and Customer Experience challenges at the station will be addressed

Detour Routes to Georgia State

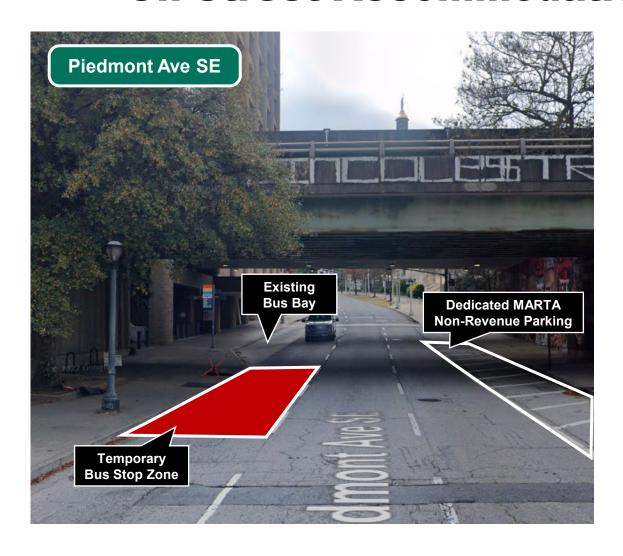


- Temporary bus stop zones to be added on Piedmont Ave and Jesse Hill Jr Dr
- Additional layover-only space will be added on Jesse Hill Jr Dr
- On Piedmont Ave, we will be converting no parking areas to dedicated parking for MARTA fleet vehicles



Detoured bus operations to be relocated to these areas

Detour Routes to Georgia State On-Street Accommodations



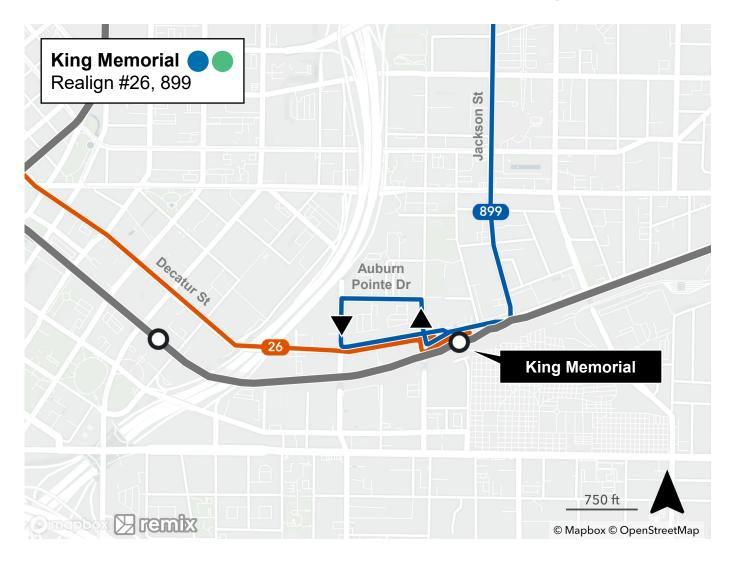


Detour Routes to Georgia State On-Street Accommodations



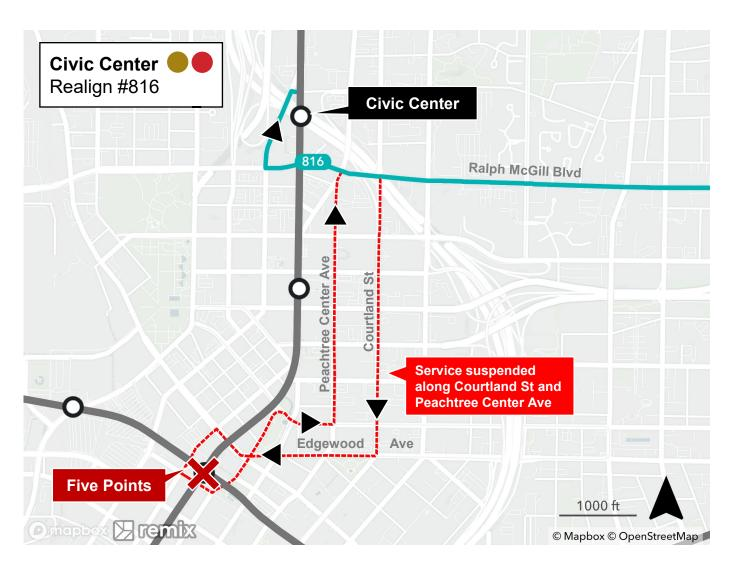
- On Jesse Hill Jr Dr, a temporary bus stop to be added under the freight railroad bridge
- Additional layover-only space to be established along Jesse Hill Jr Dr, clear of the GSU Petit Science Center service driveway

Detour Routes to King Memorial



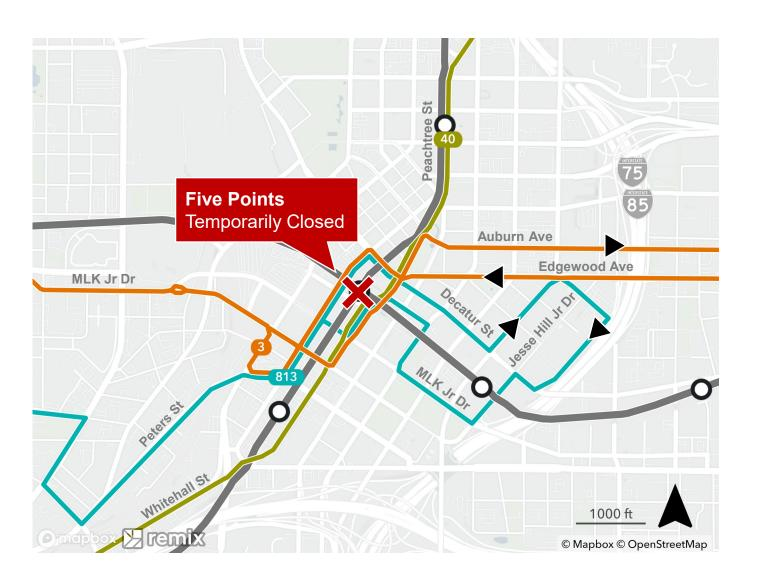
- Realign the following routes to King Memorial Station
 - 26 Marietta St/Perry Blvd
 - 899 Old Fourth Ward
- Does not require additional on-street accommodations

Detour Service to Civic Center



- Realign the following route to Civic Center Station
 - 816 North Highland Ave
- Does not require additional onstreet accommodations
- Service suspended along
 Courtland St and Peachtree
 Center Ave, though closed stops
 will remain within walking
 distance of other service

Maintain Five Points Area Access by Through-Routing



- Five Points Station area is within ½ mile (10-minute walk) of other stations
- Three bus routes will continue to operate through the area during the station closure
 - Route 3 Martin Luther King Jr Dr/Auburn Ave
 - Route 40 Peachtree St/ Downtown
 - Route 813 Atlanta University Center



Five Points Transformation – ADA Rail Line Transfer Shuttle

SERVICE PLAN

Daily Service Hours: 22

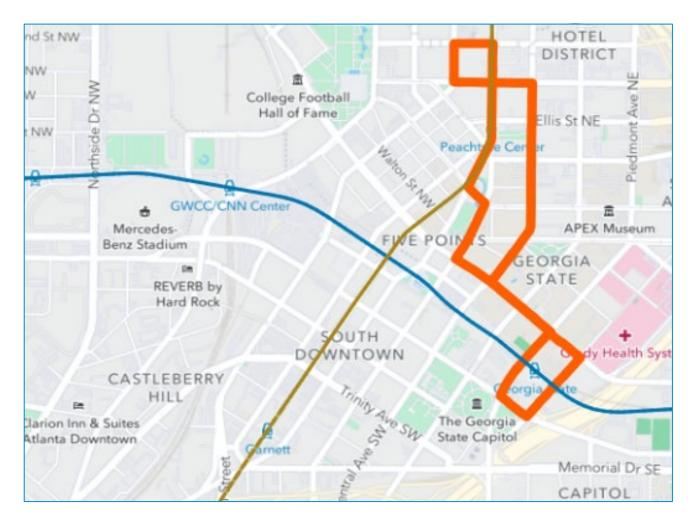
Headway: Approx. -5 Mins or Load n' Go

Runtime: 10 Minutes Roundtrip

Route Miles: 2.33

Daily Buses needed: 3

This Alignment will connect **Georgia State Station to Peachtree Center Station** to accommodate
North / South to East / West Transfers for nonambulatory customers





Construction Contract – CMAR Delivery

- Skanska USA Building Inc, currently is performing preconstruction services during design of the Five Points Station.
- These services are in conjunction with SOM (designer) to provide detail plans and designs to deconstruct, demolish, and build back a new canopy structure at the Five Points Station.
- Currently, deconstruction and demolition are planned to start in June 2024. Once, the remaining design packages are complete, Skanska will be able to progress to the transformation phase of construction.





Deconstruction Major Tasks

- Advertise forthcoming station entrance closure and construction.
- Secure construction area with fencing.
- Close entrance of station.
- Isolate concourse and plaza level power from platforms.
- Close Alabama Street (south face of station) to service as a staging area.
- Engineer removal of existing post tension concrete structure.
- Maintain existing waterproofing.

Before deconstruction will start, all services provided by the Authority- Hope Office, Lost and Found, Reduced Fare, Ride Store, and Police - will be relocated to a temporary compound at Ashby Station West parking lot.





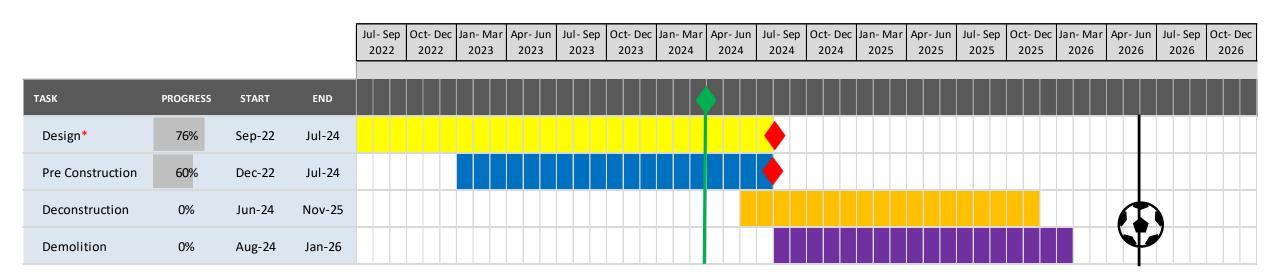
Demolition Major Tasks

- Relocate, cap and seal existing fire protection system to only service the platforms.
- Remove existing furniture.
- Remove existing escalators.
- Clear vegetation and concrete off site.





Deconstruction / Demolition Schedule



*Design:

- Deconstruction and Demolition at 100%
- Build Back at 60%

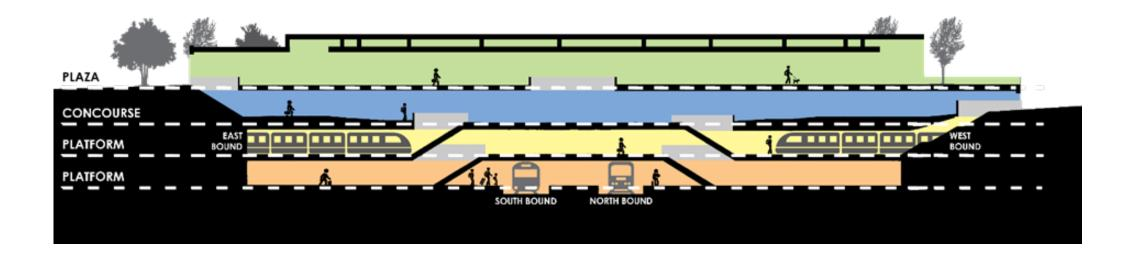
Future Construction

- Civil
- Vertical Transportation
- Transformation (Canopy)



Next Steps

- Received revised proposal from Skanska, under review.
- Future resolution to approve the Authorization of funding for Deconstruction of the existing canopy and Demolition of select infrastructure inside the station. Will return to the Board once the cost and DBE percentages have been finalized with Skanska.





Thank You



INFILL STATIONS





Proposed Murphy Crossing infill station location

1



STREETCAR EAST EXTENSION

Work on this project is focused on two areas of study:

- The feasibility and cost for replacing wired streetcars with smaller, electric, offcatenary wire trains.
- How to improve the efficiency and experience of the existing streetcar.

